# Lessons from Urban Wetlands

Mangroves in Freshwater and Carbon Sequestration



# DHI is global



# **Our Capabilities**

# **Software Technology**

Numerical/Biogeochemical/Ecological Models

# **Consultancy Services**

- Environmental Impact Assessment
- Environmental Management and Monitoring Plan
- Carbon Advisory
- Sustainability Advisory





## **Carbon Sequestration in Urban Wetlands**



#### Fower Dome Waterview Room

THURING

 $\bigcirc$ 

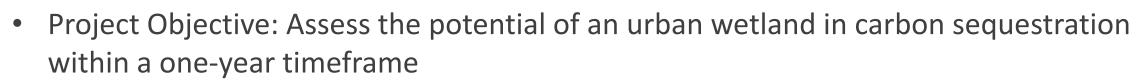
Kingfisher Wetlands

In 2021, Gardens by the Bay had the opportunity to develop the area now known as Kingfisher Wetlands into a central urban wetland.

- Popular birding site
- 15,000 sqm which contains 200 native true mangroves and mangrove associates
- Addition of cascades to promote biodiversity and water circulation



## Pilot study on carbon sequestration in ponds



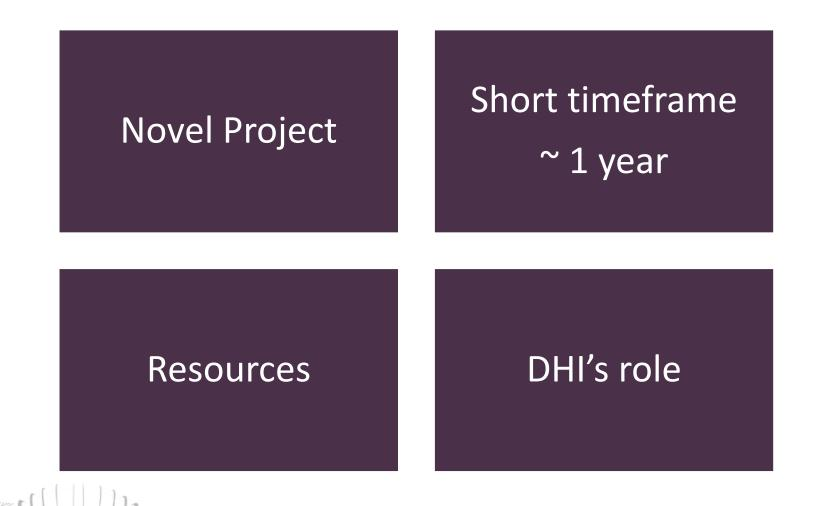
• Study Area : Frog and Lotus Pond



- . Open, more foot traffic
- 2. Consists of mature and young mangroves
  3. Larger than Frog Pond

## **Project Considerations**





## Role of Mangroves in Carbon Sequestration



# Mangroves

- Trees, ferns, shrubs, palms located in the intertidal zone
- Distinct morphology i.e., roots, viviparous plants
- Provide ecosystem services e.g., carbon sequestration, coastal protection, support biodiversity



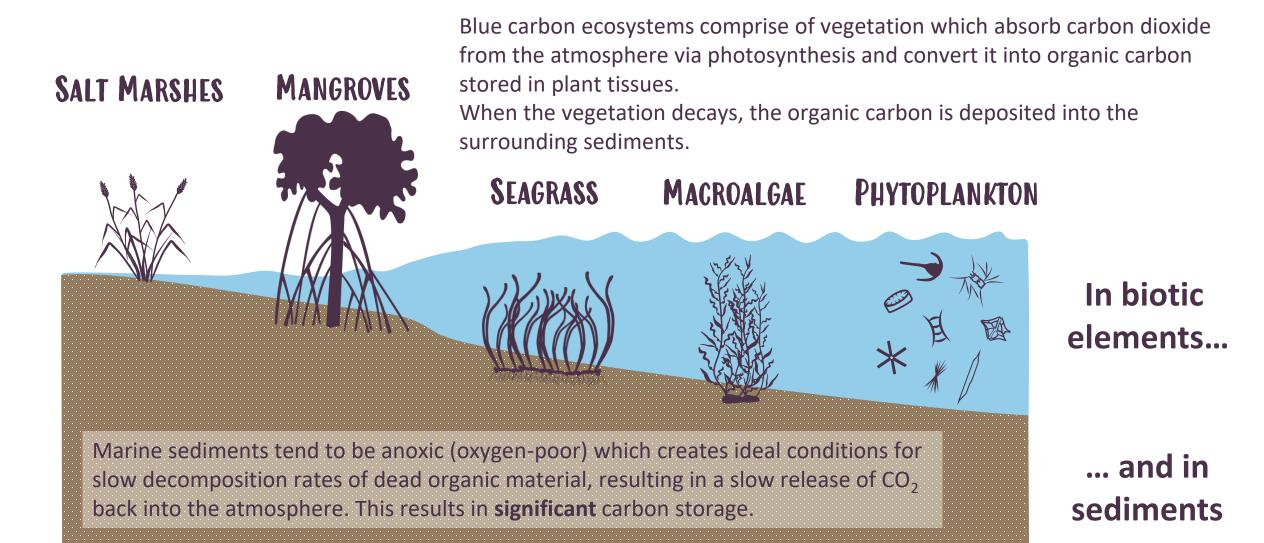
Intertidal zones

Mangrove Sapling

Rhizophora roots

Sonneratia roots

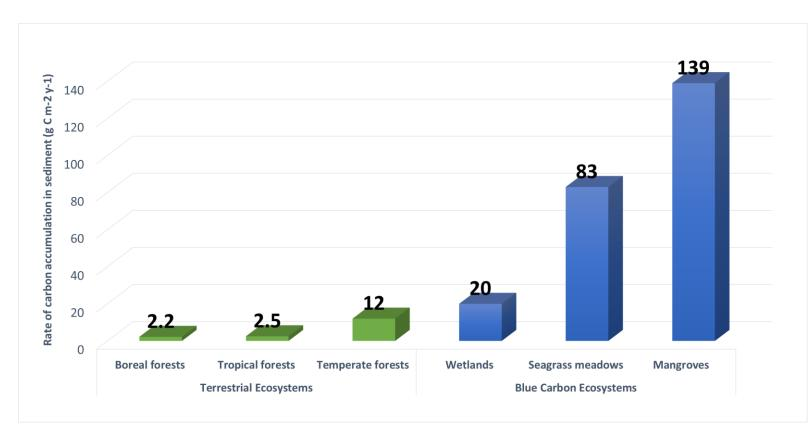
## **Blue Carbon Ecosystems**



C DHI

## **Comparison of carbon sequestration rates**

#### **Annual Sediment Carbon Sequestration Rate**



Adapted from Lafolley & Grimsditch (2009)

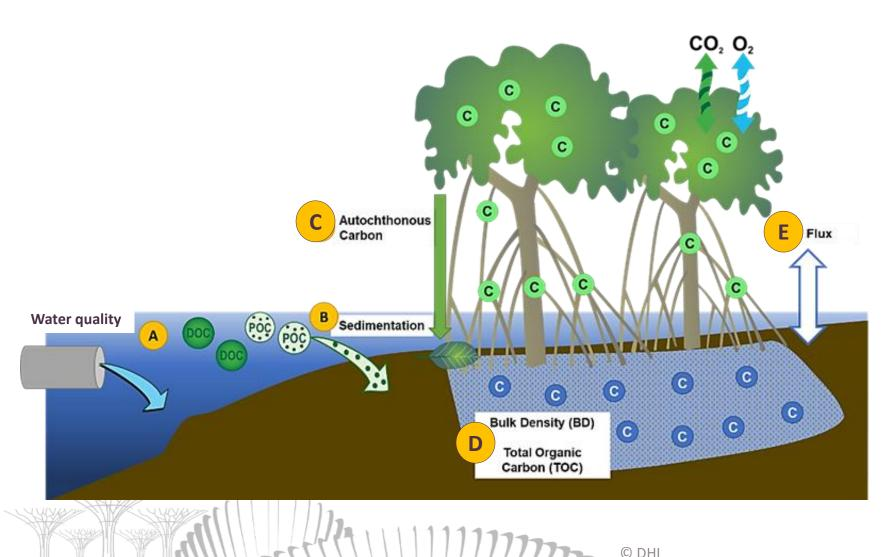
Marine habitats store more carbon annually compared to terrestrial ecosystems

Mangroves have one of the highest carbon sequestration rates relative to other blue carbon ecosystems

## Blue Carbon Sources in Kingfisher Wetlands



#### **Blue Carbon Cycle – Closing the Loop**





#### **Carbon Input**

(A) Water quality (TOC, DOC, POC)

(B) Sedimentation Rate (Sediment carbon)

(C) Aquatic Flora and Aquatic Fauna (C) Mangroves

- Survivability and health of transplants
- Carbon content from living biomass and leaf litter

#### Carbon Output

(D) Sediment Carbon Stock Total organic carbon stock within the pond sediments

#### **Carbon Pathways**

(E) CO<sub>2</sub> gas flux Measurement of CO<sub>2</sub> emitted from the sediments in the system

## Input : Water quality

- Three water quality samples collected in each pond
  - In-situ and ex-situ samples collected
  - Nine water quality parameters tested
    - > Temperature
    - Dissolved Oxygen
    - ≻ pH
    - > Turbidity
    - > Salinity
    - Total Suspended Solids
    - > Nutrients (NO3, NO2, TN, TP)
    - ➢ Organic Carbons (TOC, DOC, POC)
    - > Chlorophyll-a







#### **Input : Sedimentation Rate**



#### **METHODS**

Three sediment traps deployed in each pond for 7 days
 Dry weight was analyzed and calculated for sedimentation rate





### Input : Aquatic Flora



- Visual estimate of flora cover using a 0.5m by 0.5m quadrat in each pond
- Samples were collected and analyzed for organic carbon content (%)



#### **Input : Aquatic Fauna**



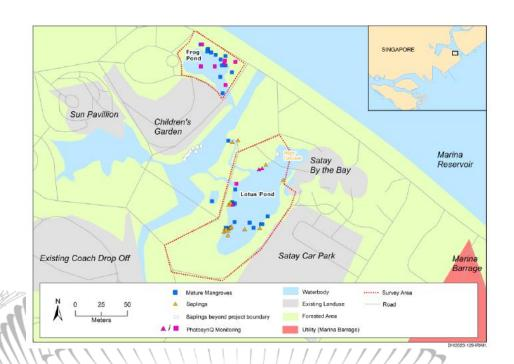
- Two fish traps and six minnow traps deployed in each pond for 24 hours
- Push and scoop netting conducted at 3 points in each pond



# Input : Mangroves aboveground and belowground biomass



- Mature and young mangroves monitored quarterly in Frog Pond and Lotus Pond
- Survival and health profiles were documented
- Total above-ground biomass and below-ground biomass estimated based on the diameter at breast height (DBH) of the trees and the species mean wood density





### **Input : Leaf Litter**



- Three leaf litter traps deployed for 72 hours close to the pond's edge
- Dry weight was analyzed and calculated for organic carbon content (%)



### **Output: Sediment Carbon Stock**




- Three sediment core samples collected in each pond
  - Cored to a depth of 15cm
  - Analyzed for particle size distribution, total organic carbon (TOC%), bulk density and sediment organic carbon



#### Gardens by the Bay

## **Carbon pathways**

- CO<sub>2</sub> was measured close to the pond's edge
- The sampling interval was set to 10 min for a full 24hour cycle to measure the CO2 efflux of the microbial layer in the topsoil



## Key Takeaways



## Health of the ecosystem Mangrove survivorship



- In January 2023, 100% of mature transplants and 45% of saplings survived.
- Saplings with highest survivability was
   *Lumnitzera* sp., followed by *Bruguiera* sp.
- Areas with high sapling survivability:
   Carpark, Front of Bird Hide



## Health of the ecosystem Species Documentation

- 65 terrestrial species recorded
  - 9 species of reptiles
  - 2 mammals
  - > 30 species of birds, including migratory and C.S. species
- > 5 species of fish





Amphilophus citrinellus cf. Midas cichlid



*Ixobrychus sinensis* Yellow bittern *Chrysopelea paradisi* Paradise gliding snake

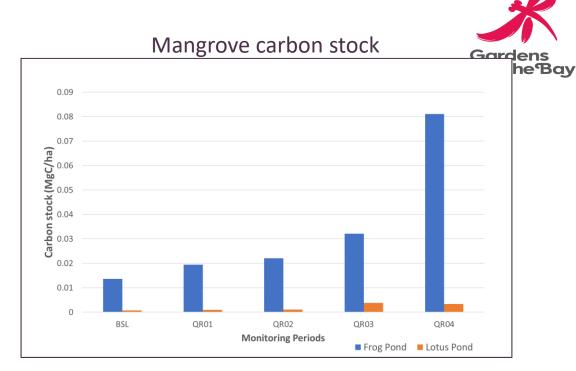
## Carbon Stock Mangrove and Sediment

Mangrove carbon stock increased from Baseline to Last Monitoring Period.

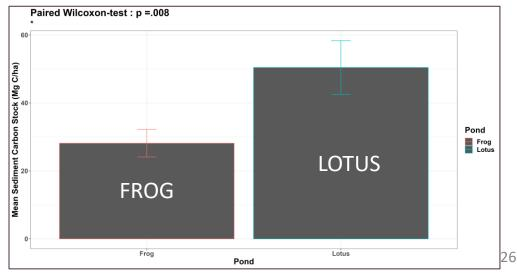
Mangrove carbon stock in Frog Pond : 0.0182 to 0.0810 MgC/ha is higher than in Lotus Pond: 0.000673 to 0.00338 MgC/ha

Mean sediment carbon stock in Lotus Pond (50.4 $\pm$ 7.90 MgC/ha) is significantly higher than in Frog Pond (28.2 $\pm$ 4.05 MgC/ha)





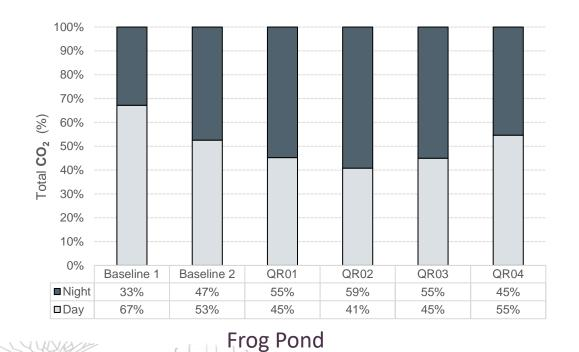
#### Sediment carbon stock

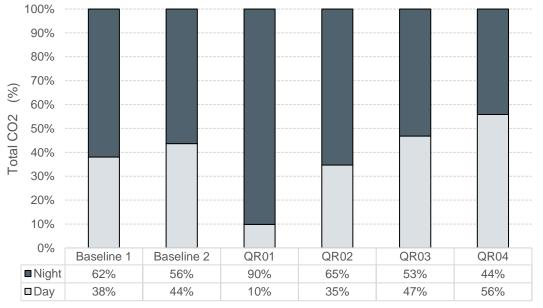


## **Carbon Flux**



Overall, Night CO<sub>2</sub> (Respiration) > Day CO<sub>2</sub> (Photosynthesis) Higher CO<sub>2</sub> variability in Lotus Pond as compared to Frog Pond





Lotus Pond

27

## **Conclusions and Recommendations**







- Some species of mangrove saplings (*Brugueira, Lumnitzera*) had higher survivability in these freshwater environments
- Urban wetlands, such as Kingfisher Wetlands, were found to have higher sediment carbon stock as compared to local natural blue carbon ecosystems which make them feasible sites for urban carbon capture
- Urban wetlands play a role in climate change solutions by sequestering carbon, supporting biodiversity and providing recreational value

## **Recommendations**



Conduct Scoping Assessment

 Numerical model can identify potential planting areas by simulating biogeochemical conditions of pond



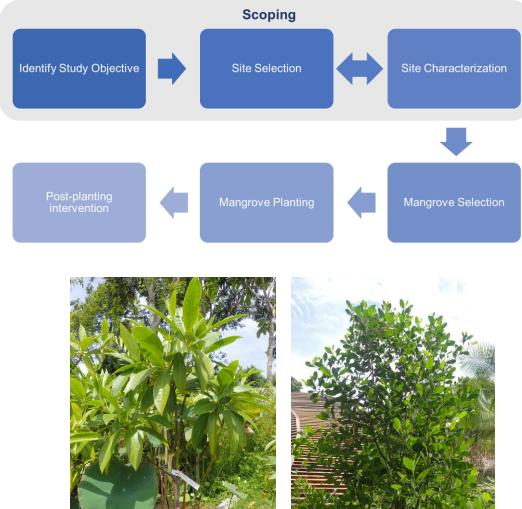
Appropriate selection of mangroves (species, age) and post-planting care



Longer study period for comparable long-term results with natural blue carbon systems



Scaling efforts required to remove one metric tonne of CO<sub>2</sub> in order to be eligible for carbon © DHICREditing



Bruguiera sp.

Lumnitzera sp.

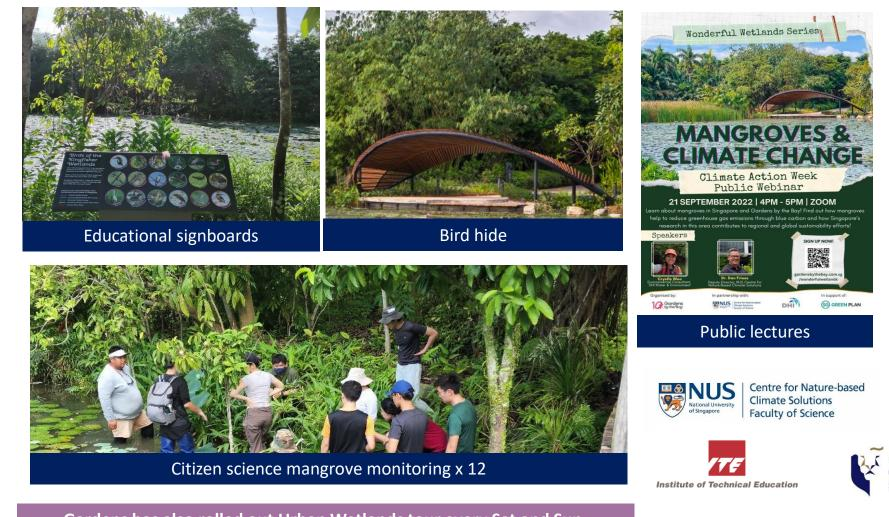
## **Beyond Carbon Sequestration**



#### **Community Engagement**

Since its launch in Nov 2021, Kingfisher Wetlands has attracted more than 510,000 visitors





Gardens has also rolled out Urban Wetlands tour every Sat and Sun. Over 630 participants have attended this tour since Dec 2022

New



#### Community mangrove planting











6 partners 17 activities

